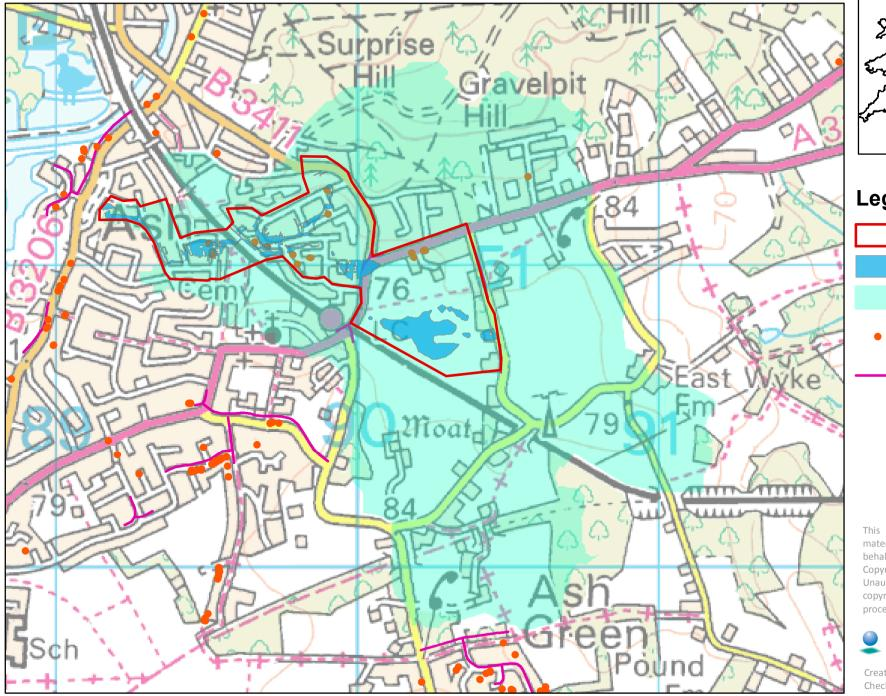
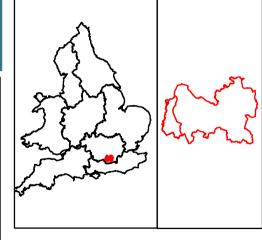
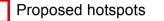
Ash Surface Water Study Ash Station Area (Harpers Road) hotspot









Predicted flooding - 30 yr

Catchment

- GBC flood calls and sandbag requests
 - SCC wetspot database

This map is reproduced from Ordnance Survey material with the permission of Ordnance Survey on behalf of Her Majesty's Stationery Office. © Crown Copyright.

Unauthorised reproduction infringes Crown copyright and may lead to prosecution or civil proceedings. 100023397, 2014



Created by: Christopher Stocks (04/06/2014) Checked by: Ali Cotton (04/06/2014)