

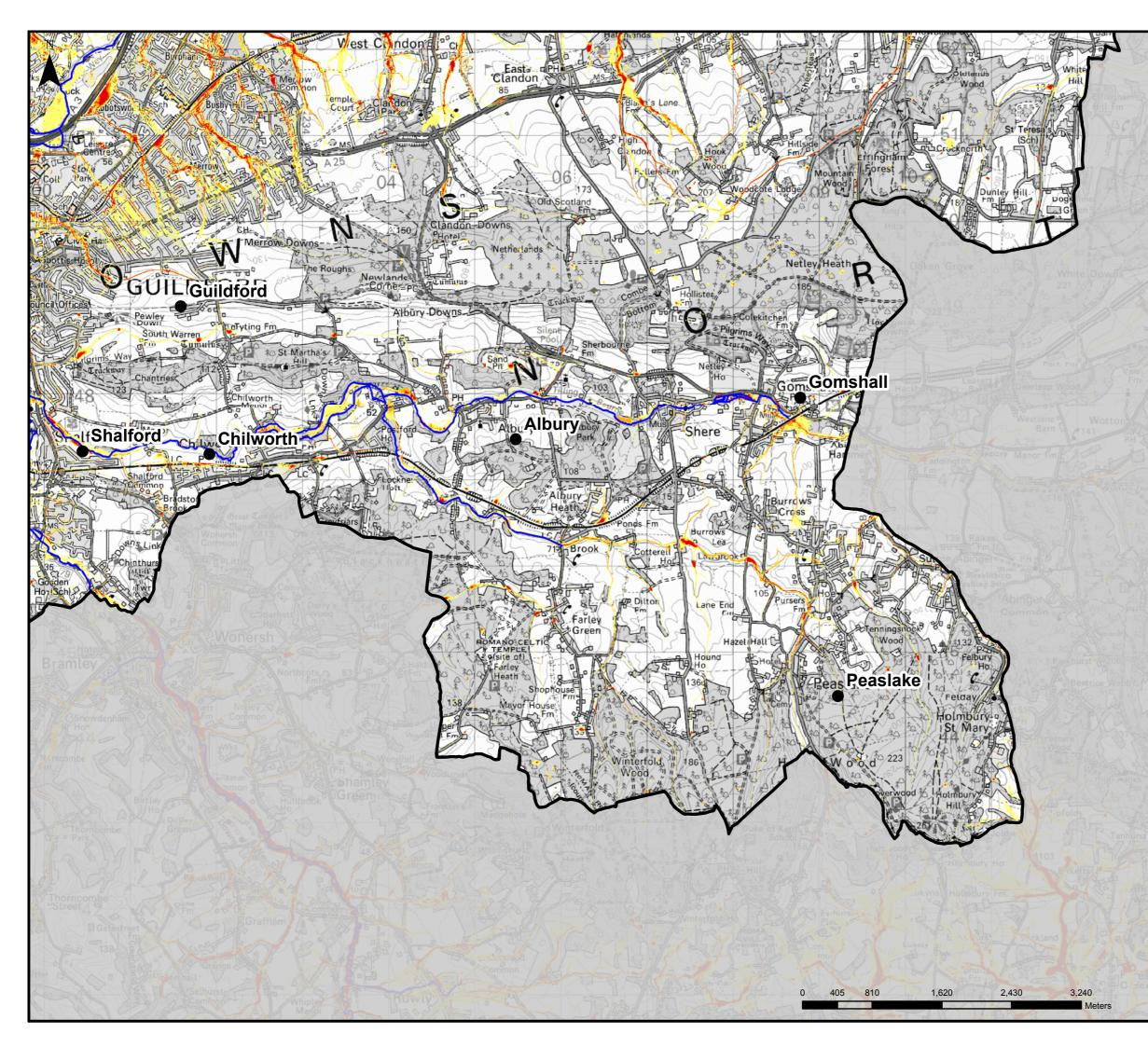
### <u>Notes</u>


NOTE THE PROPERTY OF THIS DRAWING AND DESIGN IS VESTED IN CAPITA LIMITED AND MUST NOT BE COPIED OR REPRODUCED IN ANYWAY WITHOUT THEIR WRITTEN CONSENT.

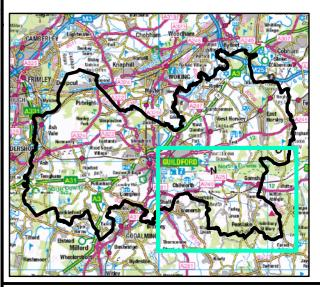
FLOOD DATA PROVIDED BY THE ENVIRONMENT AGENCY 2014. ALL RIGHTS RESERVED (REF: PRE4990).

REPRODUCED FROM ORDNANCE SURVEY MAPPING WITH THE PERMISSION OF THE CONTROLLER OF HER MAJESTY'S STATIONERY OFFICE. © CROWN COPYRIGHT. ALL RIGHTS RESERVED. GUILDFORD OS COPYRIGHT (100025452) 2014 UNAUTHORISED REPRODUCTION INFRINGES COPYRIGHT AND MAY LEAD TO PROSECUTION OR CIVIL PROCEEDINGS.

Guildford SFRA					
GUILDFORD BOROUGH					
Scale at A3 1:41,000	Date July 2015	<b>Drawn b</b> GA	У	Approved by LM	
Figure 6A-3 Surface Water Flood Risk- Velocity					
CAPITA CAPITA Flood Risk Management London EC2V 7NQ					
DRAWING NUMBER CS074594/Fig6A-3			REV -	1	







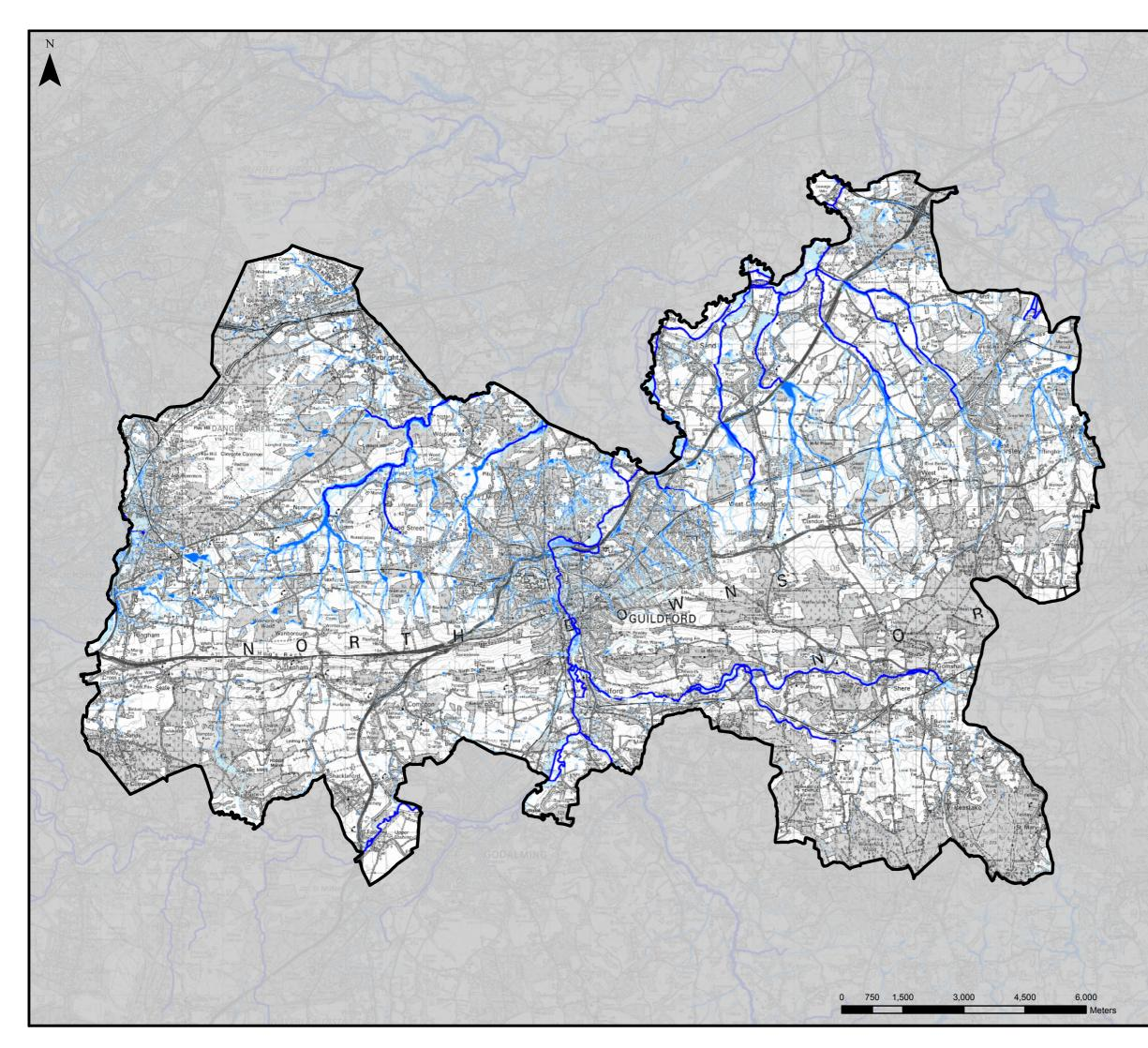
## <u>Notes</u>

NOTE THE PROPERTY OF THIS DRAWING AND DESIGN IS VESTED IN CAPITA LIMITED AND MUST NOT BE COPIED OR REPRODUCED IN ANYWAY WITHOUT THEIR WRITTEN CONSENT.

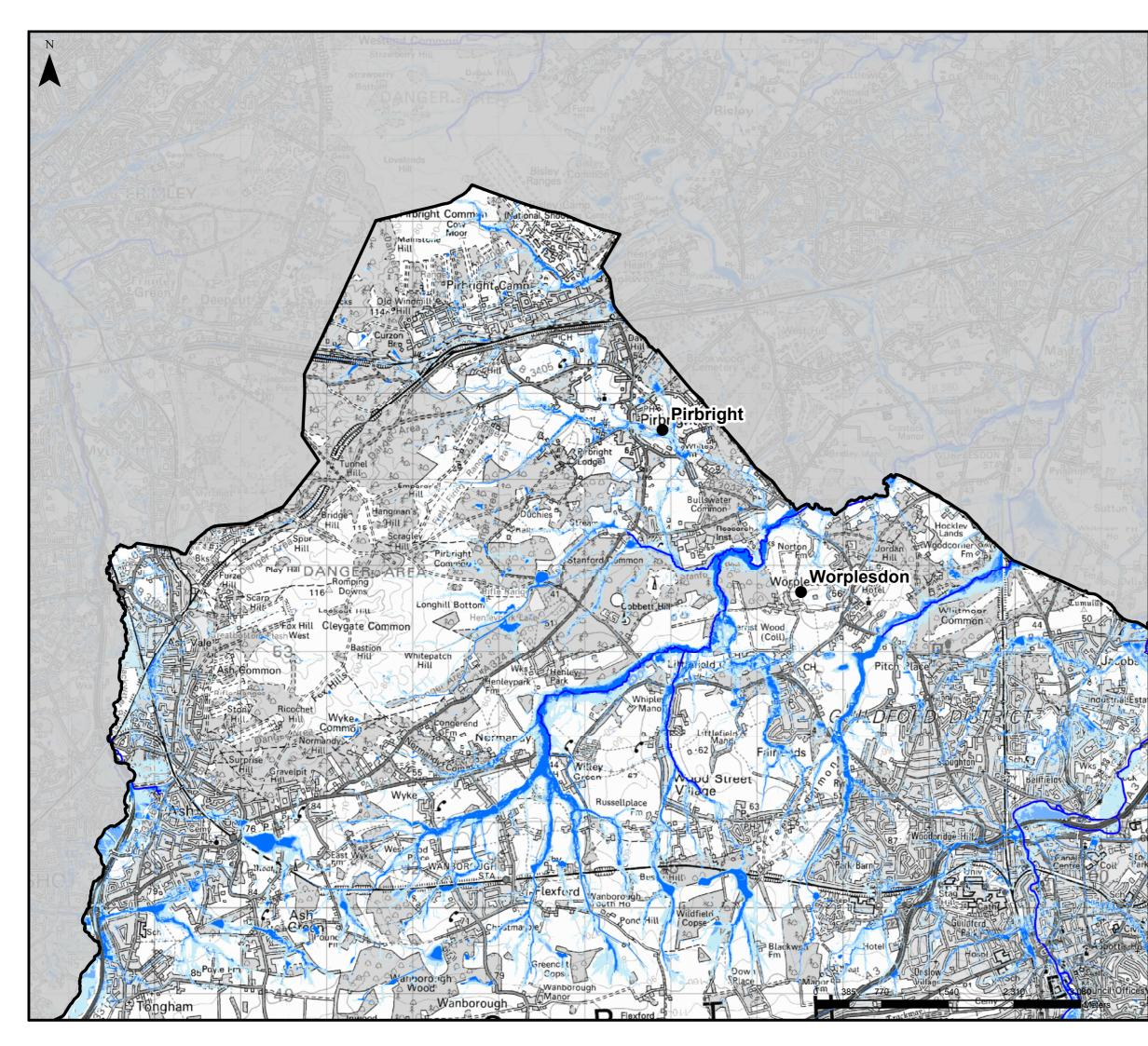
FLOOD DATA PROVIDED BY THE ENVIRONMENT AGENCY 2014. ALL RIGHTS RESERVED (REF: PRE4990).

REPRODUCED FROM ORDNANCE SURVEY MAPPING WITH THE PERMISSION OF THE CONTROLLER OF HER MAJESTY'S STATIONERY OFFICE. © CROWN COPYRIGHT. ALL RIGHTS RESERVED. GUILDFORD OS COPYRIGHT (100025452) 2014 UNAUTHORISED REPRODUCTION INFRINGES COPYRIGHT AND MAY LEAD TO PROSECUTION OR CIVIL PROCEEDINGS.

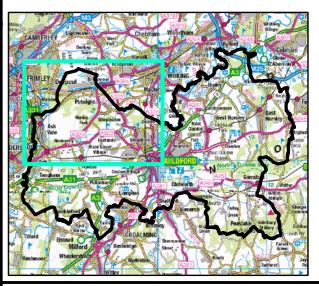
Guildford SFRA						
GUILDFORD BOROUGH						
Scale at A3 1:41,000	Date July 2015	<b>Drawn b</b> GA	у	Approved by LM		
Figure 6A-4 Surface Water Flood Risk- Velocity						
CAPITA CAPITA Flood Risk Management EC2V 7NQ						
DRAWING NUMBER CS074594/Fig6A-4			REV -			



THIS DRAWING MAY BE USED ONLY FOR					
HIS DRAWING MAY BE USED ONLY FOR         HE PURPOSE INTENDED         Borough Administrative Boundary         Main River         Predicted likelihood of surface water flooding - Depth         High - 1 in 30 year         Medium - 1 in 100 year         Low - 1 in 1000 year         Very Low - Less than 1 in 1000 year					
Notes Note the property of this drawing and design is Vested in Capita Limited and Must Not be copied or Reproduced in Anyway without their written Consent.					
FLOOD DATA PROVIDED BY THE ENVIRONMENT AGENCY 2014. ALL RIGHTS RESERVED (REF: PRE4990).					
REPRODUCED FROM ORDNANCE SURVEY MAPPING WITH THE PERMISSION OF THE CONTROLLER OF HER MAJESTY'S STATIONERY OFFICE. © CROWN COPYRIGHT. ALL RIGHTS RESERVED. GUILDFORD OS COPYRIGHT (100025452) 2014 UNAUTHORISED REPRODUCTION INFRINGES COPYRIGHT AND MAY LEAD TO PROSECUTION OR CIVIL PROCEEDINGS.					
Guildford SFRA					
GUILDFORD BOROUGH					
Scale at A3 1:87,000	Date July 2015	<b>Drawn b</b> GA	-	Approved by LM	
Figure 6B Surface Water Flood Risk- Depth Overview					
Consultant CAPITA Flood Risk Management EC2V 7NQ					
DRAWING NUMBER CS074594/Fig6B			REV -		



# Legend Borough Administrative Boundary Main River Predicted likelihood of surface water flooding - Depth High - 1 in 30 year Medium - 1 in 100 year Low - 1 in 1000 year Very Low - Less than 1 in 1000 year



## <u>Notes</u>

NOTE THE PROPERTY OF THIS DRAWING AND DESIGN IS VESTED IN CAPITA LIMITED AND MUST NOT BE COPIED OR REPRODUCED IN ANYWAY WITHOUT THEIR WRITTEN CONSENT.

FLOOD DATA PROVIDED BY THE ENVIRONMENT AGENCY 2014. ALL RIGHTS RESERVED (REF: PRE4990).

REPRODUCED FROM ORDNANCE SURVEY MAPPING WITH THE PERMISSION OF THE CONTROLLER OF HER MAJESTY'S STATIONERY OFFICE. © CROWN COPYRIGHT. ALL RIGHTS RESERVED. GUILDFORD OS COPYRIGHT (100025452) 2014 UNAUTHORISED REPRODUCTION INFRINGES COPYRIGHT AND MAY LEAD TO PROSECUTION OR CIVIL PROCEEDINGS.

Guil	dfor	d S	FRA	
G			ORD UGH	
 _		_		

Scale at A3 Date 1:41,000 July

July 2015

Drawn by GA Approved by LM

# Figure 6B-1 Surface Water Flood Risk- Depth

