Shalford Green

Parking locations and restrictions around Shalford Green

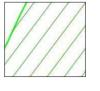


Parks and Leisure Services Guildford Borough Council Shalford Green Locations under consideration



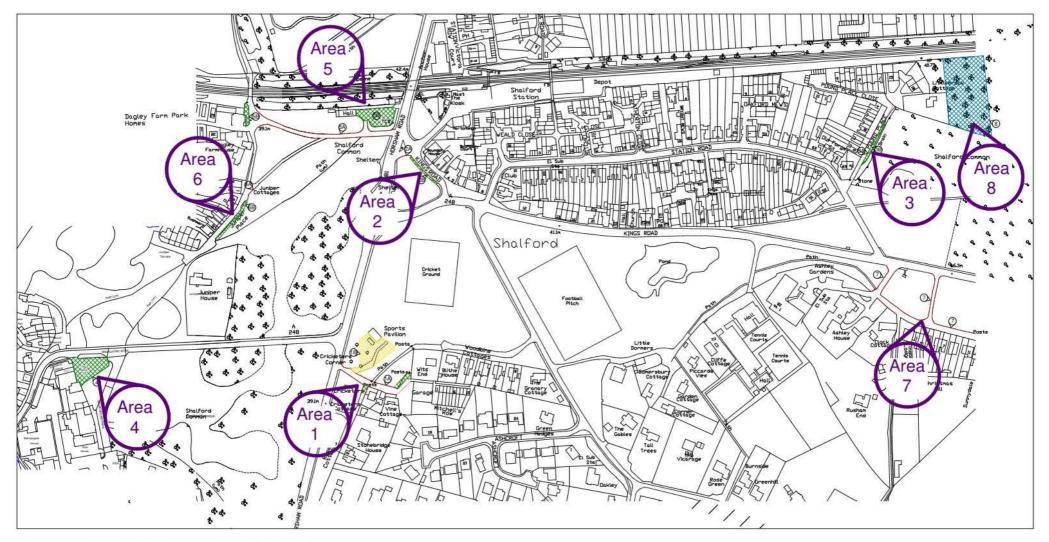


- Area 1 Huber's Garage / Mitchell's Row
- Area 2 Kings Road Shop Front
- Area 3 Pound Place
- Area 4 Parrot Pub car park
- Area 5 Recycling car park & Dagley Lane access road
- Area 6 Dagley Lane / Juniper Terraces
- Area 7 Approaches to Ashley Gardens & Christmas Hill
- Area 8 Exchange Land



Registered Common Land (CROW Act 2000)





- Area 1 Huber's Garage / Mitchell's Row
- Area 2 Kings Road Shop Front
- Area 3 Pound Place
- Area 4 Parrot Pub car park
- Area 5 Recycling car park & Dagley Lane access road
- Area 6 Dagley Lane / Juniper Terraces
- Area 7 Approaches to Ashley Gardens & Christmas Hill
- Area 8 Exchange Land



Area 1. Huber's Garage & Mitchell's Row



Area 1. Huber's Garage & Mitchell's Row

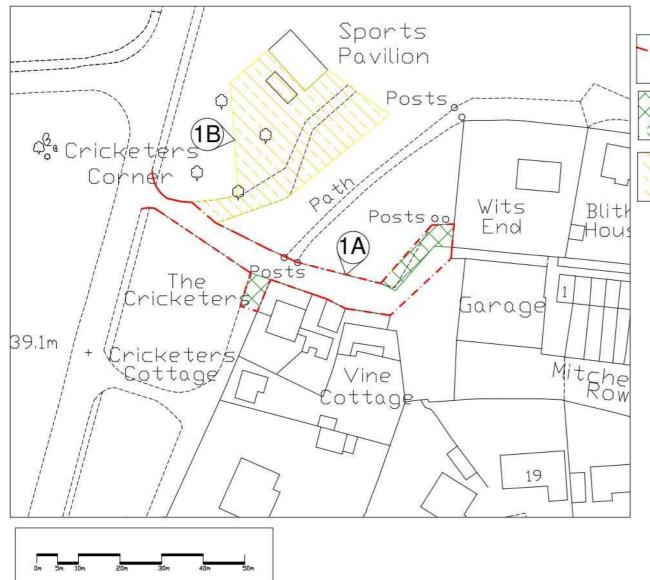


Area 1A - View of Huber's garage from Horsham Road



G

Area 1B - View of the parking area used by the cricket club.



1A Physical Barrier to prevent access 1A Designated parking area With/without controls 1B Cricket Club parking area

- Yellow Hatch Cricket Club parking area
- Green Hatch Designated parking area:
- 3 to 4 car parking spaces in front of Mitchell's Row
- 2 car parking spaces next to the cottages.
- Red dotted line shows access restrictions



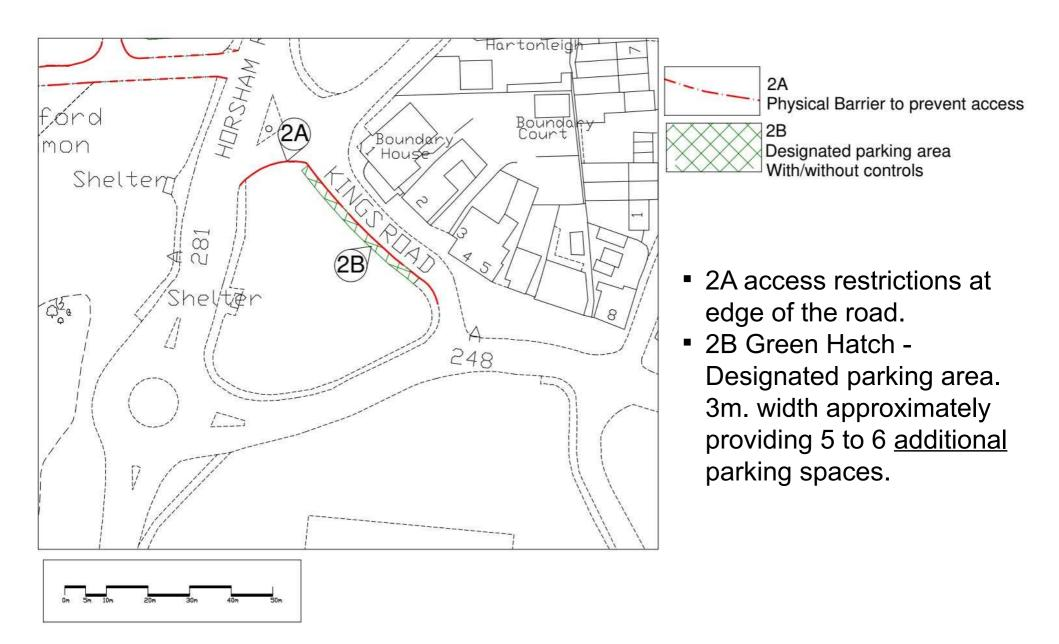


Area 2. Kings Road shop front



Kings Road looking towards Horsham Road





Area 2 – Kings Road shop front



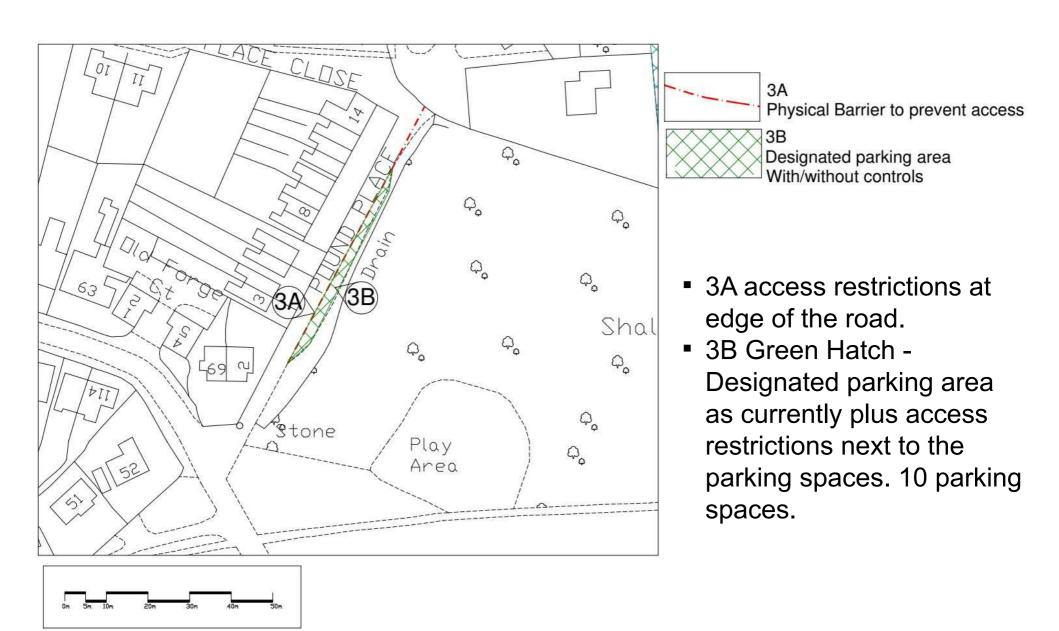
Area 3. Pound Place



Pound Place looking towards Station Road



Pound Place from Station Road junction



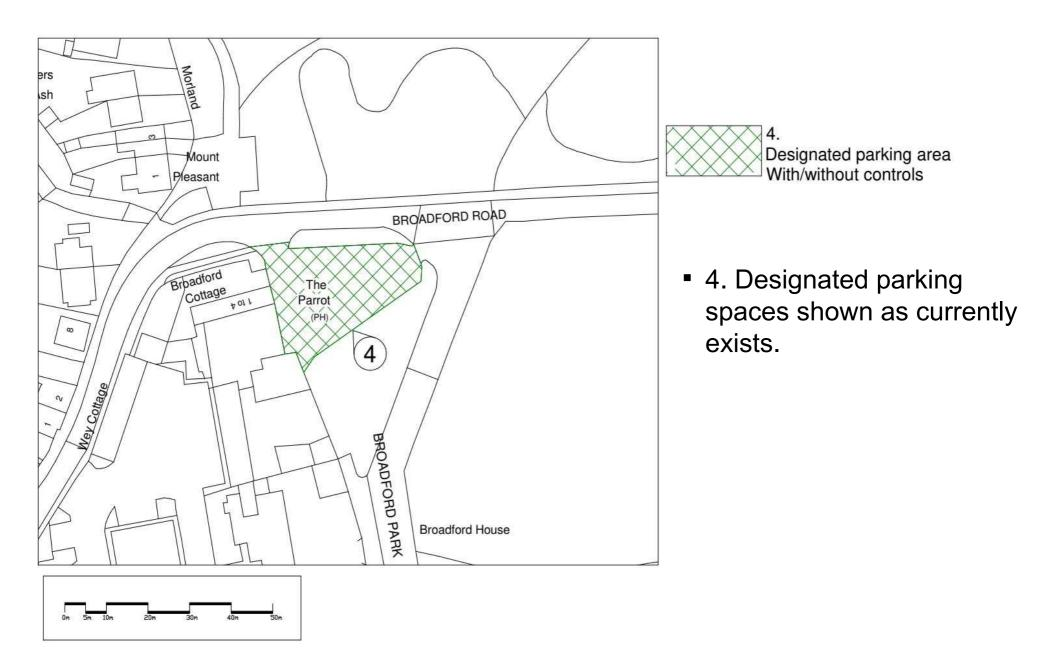
Area 3 - Pound Place



Area 4. Parrot Pub car park







Area 4 – Parrot Pub car park



Area 5. Recycling car park & Dagley Lane access road



Recycling car park corner of Dagley Lane and Horsham Road



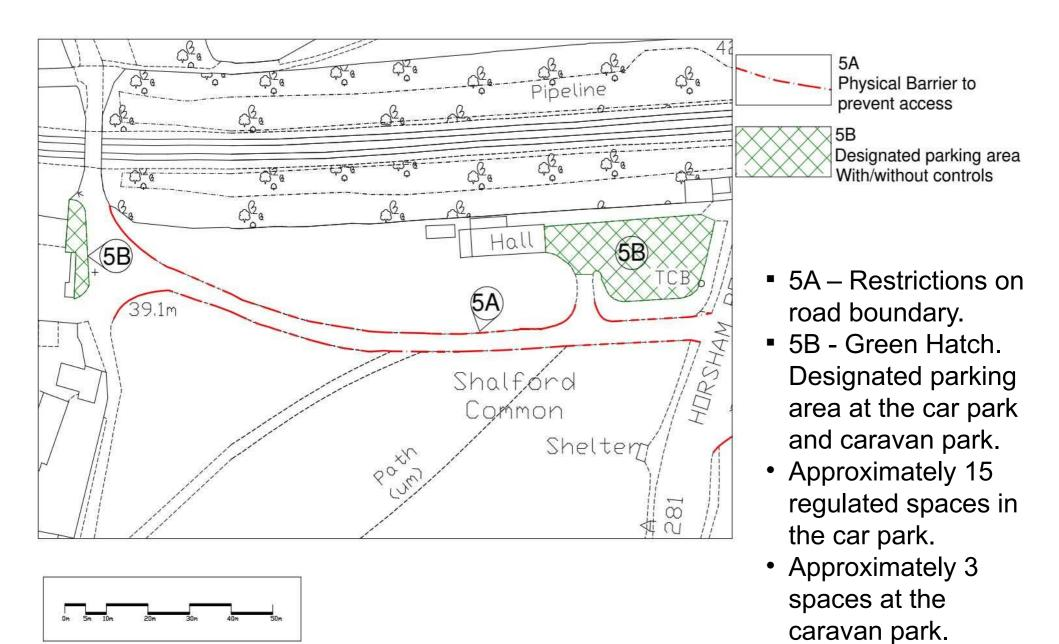
Recycling car park looking from Horsham Road

Area 5. Recycling car park & Dagley Lane access road



Dagley Lane looking from Horsham Road





Area 5 – Recycling car park and Dagley Lane access road

Area 6. Dagley Lane / Juniper Terraces

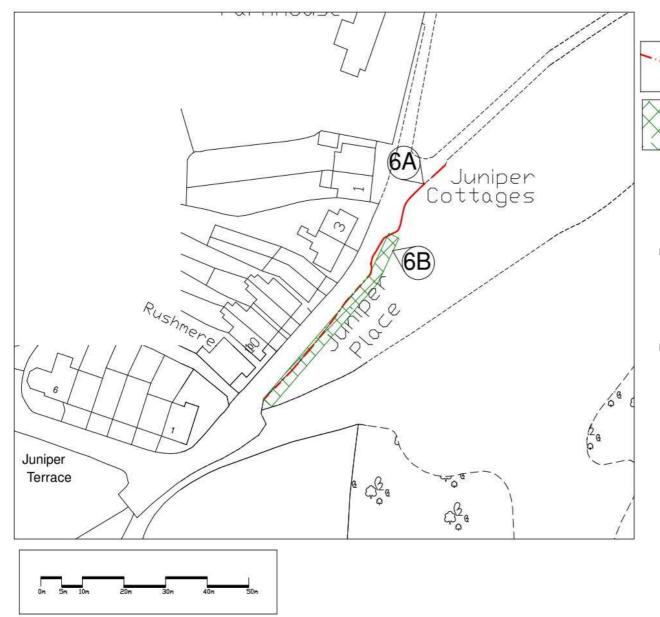


Dagley Lane looking south



Dagley Lane looking north





6A Physical Barrier to prevent access 6B Designated parking area With/without controls

- 6A access restrictions at edge of the road – remove existing car parking bays.
- 6B Green Hatch Current informal parking. Implement formalised parking layout.

Area 6 – Dagley Lane / Juniper Terraces



Area 7. Approaches to Ashley Gardens & Christmas Hill

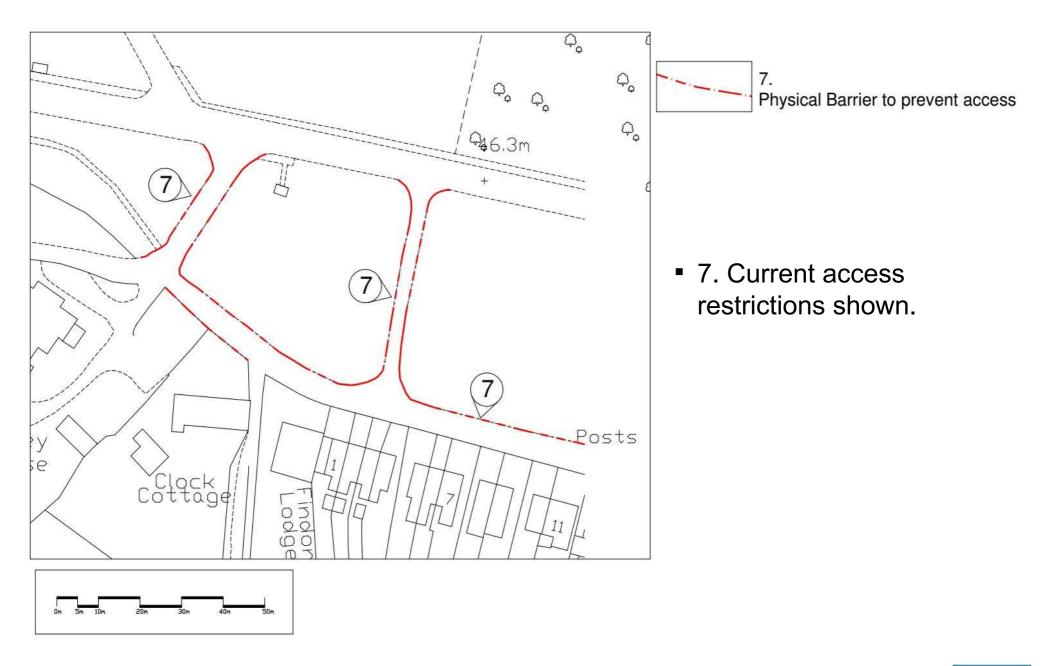


Ashley Gardens from Station Road





Ashley Gardens looking towards Milkwood



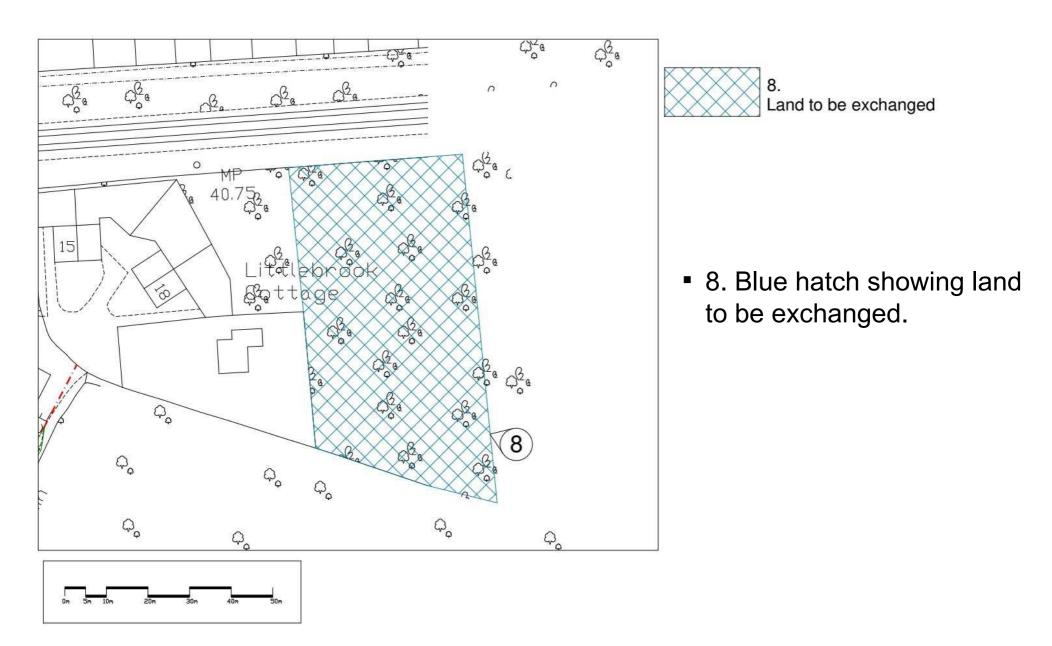
Area 7 – Approaches to Ashley Gardens & Christmas Hill



Area 8. Exchange Land







Area 8- Exchange Land



END

