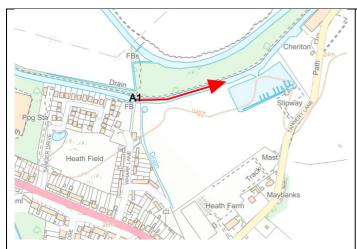
Send NDP Character Assessment - Updated Views and mapping (As a response to examiners queries)

August 2020

(FP = Footpath Reference)

Area A – Wherever you go along The Wey Navigation the views are beautiful whether it is across open fields or picturesque scenes at Triggs Lock or Worsfold Gates. There are also views in the other direction towards Woking.





A1 - Looking over Wey Navigation towards the Tannery from Highbridge (View A1)- From High Bridge, in Winter, you can see toward the historic ruins of Woking Palace

Justification – The views A1 and A2 illustrate the function of the Wey Navigation as they demonstrate the varied nature of the environment. The Broadmeads is a flood plain and here the Wey Navigation is higher than the River Wey and historically protects land and associated traditional buildings such as the Tannery on the south side of the canal.

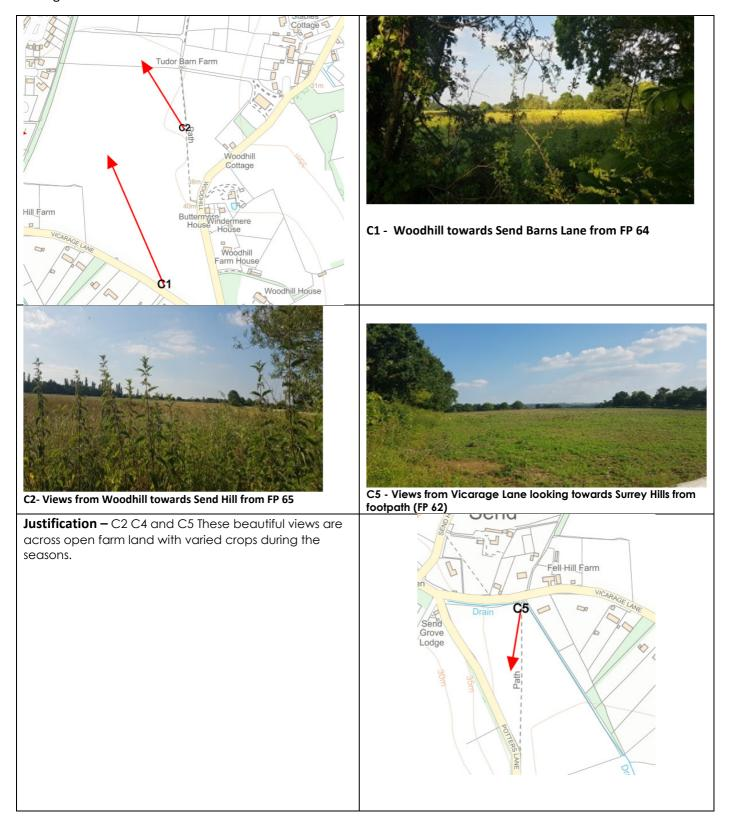





A2 - Looking over Wey Navigation from Highbridge over Broadmeads towards Old Woking (View A2)

Justification – The views from the Navigation are peaceful with a wide range of wildlife on an ever-changing landscape. There is grazing land for cattle and this area often floods in winter.

Area C - The view from Church Lane is beautiful in all directions. There are views across fields from Church Lane, Vicarage Lane and Woodhill.



Area D - Surrounded by farmland and beautiful countryside views with many trees and hedgerows. Views from Footpath 61 (in Area C) across fields in (Area D

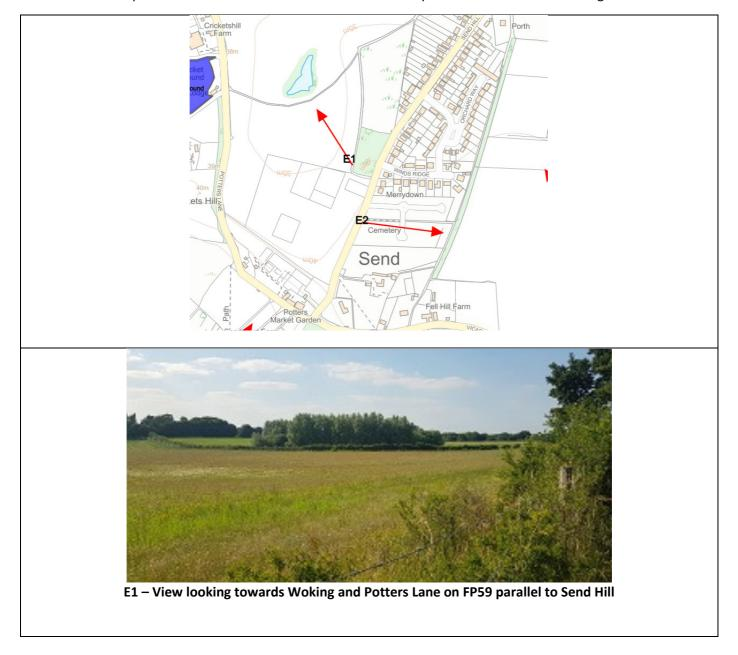


Justification D1 and D2 – There are lovely countryside views across the river valley, open fields and water meadows to the Surrey Hills beyond.





Area E - Views of open land between Potters Lane and the cemetery across fields towards Woking and Potters Lane





E2 - Path by cemetery along Footpath (FP 59) Send Hill -

E1 Justification – The open outlook over undulating farm land, grazing areas and a pond attracts a wide variety of wildlife and is beautiful in all seasons. The view extending towards the Woking tower blocks in the distance creates a sense of peace and separation from the urban environment.

E2 - Justification – This is a attractive open view of the rural cemetery looking towards the meadow burial area and the Surrey Hills.

Area F - From the houses and buildings on the left of Tannery Lane one can see North-West across the open fields to the area of the marina. (walking towards the canal, the views are on your right).






F1 - Wharf Lane – views going to Highbridge looking towards marina FP 49 (View F1)

Justification – F1 Behond the residential area at Wharf Lane leading to the Navigation, these peaceful countryside views are across open farm land looking onwards towards Tannery Lane and the marina

Area G – A very rural view with features showing the historical moated site, Manor House and the Green **Justification** – **G2 G3** These countryside views from a public footpath (F42) with open fields, hedgerows, trees and ancient moated site provide a peaceful outlook.

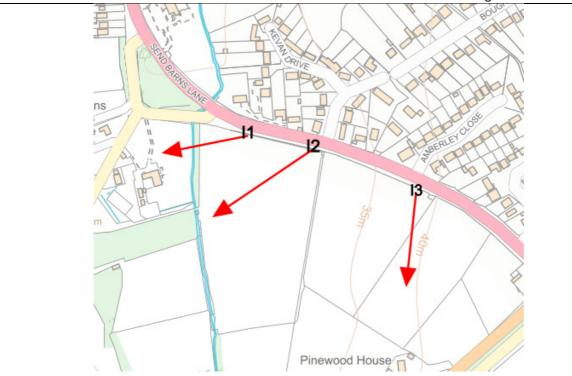


in one of the oldest parts of Send and includes a

important part of the character of this area

number of listed buildings on its perimeter which are an

Area I - The views to the south from Send Barns Lane are of hedges, fields and trees. From the north side of Boughton Hall the view is of trees. Many mature, often flowering trees are visible from all houses. A footpath (FP 42) takes you from Boughton Hall Avenue towards the ancient moated site with Aldertons behind it and amazing views towards Woking.



I1 - Send Barns Lane near where it does a detour around the triangle and re-joins the A247 (View south west looking towards Woodhill) – towards Area C



13 - Upper Send Barns Lane towards Woodhill from pavements –

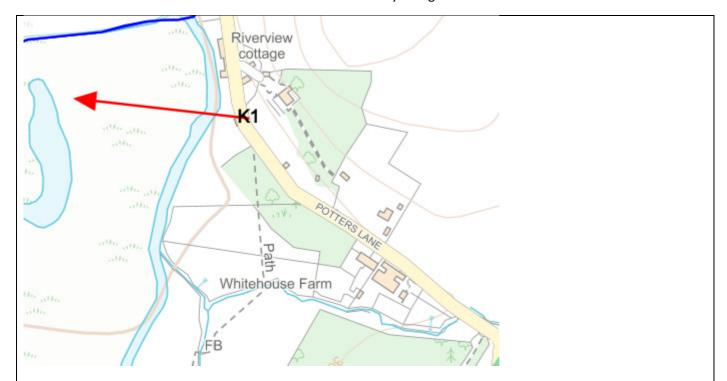


12 - Further up Send Barns Lane opposite Amberley Close looking towards New Barn Nurseries



Justification – The views across farm land create a sense of openess and a rural aspect in this green corridor next to the busy road junctions by the A3.

Area K - From Three Fords views over the fields toward the Wey Navigation

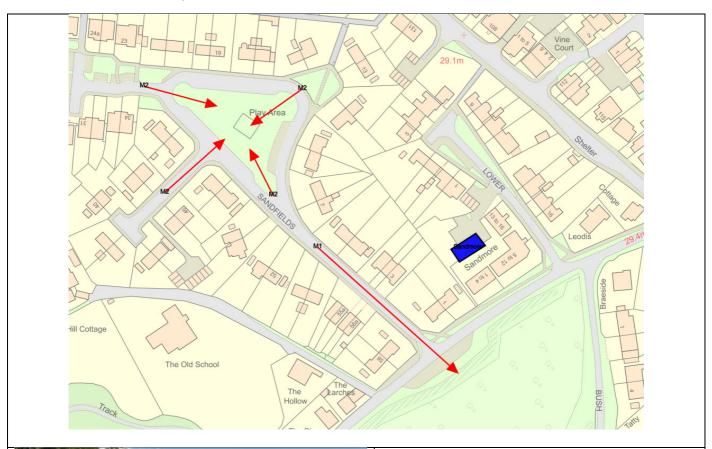




K1 - Potters Lane /near three fords Looking west towards the Wey

Justification – The open views across farm land, grazing areas and water meadows towards the River Wey provide an attractive backdrop to the busy roads surrounding.

Area M – This is a well-planned immediately post war development with modern prize winning additions - Most of Upper Sandfields has a view of the Green with houses on Send Hill overlooking the Bush Lane Woods. Pedestrians have a distant view of tree tops





M1 - Views from Sandfields towards Bushy Lane Woods

Justification M1 – The view looks towards a pleasant wooded area which hosts a wide variety of wildlife



M2 - View from Sandfields towards The Green

Justification M2 – An open outlook is provided from all sides of this estate onto a green with pleasant seating areas under trees and a small children's play area